THE UPPER PRECAMBRIAN OF SOUTH AMERICA

by
Fernando F M de Almeida*
Yociteru Hasui *
Benjamim Bley de Brito Neves**

1. INTRODUCTION

A great deal of stratigraphic, petrographic, structural, tectonic and geochronological data, as well as geological maps have been published in the past decade on the Precambrian in South America. Some synthesis has been made and the most important ones guided the elaboration of the Tectonic Maps of Brazil (Ferreira, 1972) and of South America (in print).

The Upper Precambrian (1) is the best known time interval because its geological events and units are more easily recognized. The available data on the Middle and Lower Precambrian are still insufficient for an adequate reconstruction of their geological history.

This paper presents an approach of the structural framework and tectonic evolution of the South American Continent during the Precambrian, with emphasis on the Upper Precambrian time interval.

2. THE SOUTH AMERICAN PLATFORM (2)

The South American Platform is the ancient platform of South America and occupies the major part of the continent. Its western border was reworked by tecto-orogenic processes of the Andean Chain, and its boundary is covered by sediments. To the north and east, the platform's borders are sub-

merged under the Atlantic Ocean. The Patagonian Platform, consolidated in the Upper Paleozoic, is at the southern limit of the South American Platform. The sedimentary cover over this boundary difficults to trace its exact delineation, but it should be located south of the Sierras Australes and east of the Sierras Trans-

^{*} Instituto de Geociências, Universidade de São Paulo - Caixa Postal, 20899 - São Paulo, SP - Brazil

^{**} Departamento de Geociências, Universidade Federal de Pernambuco - Caixa Postal, 1538 - Recife, PE - Brazil.

⁽¹⁾ The division of the Precambrian adopted in South America is the one proposed by Almeida (1971): Upper Precambrian, 570 - 1800 m.y., Middle Precambrian, 1800-2600 m.y. and Lower Precambrian, more than 2600 m.y.

⁽²⁾ South American Platform (Almeida, 1971) substitutes the name Brazilian Platform (Almeida, 1967).

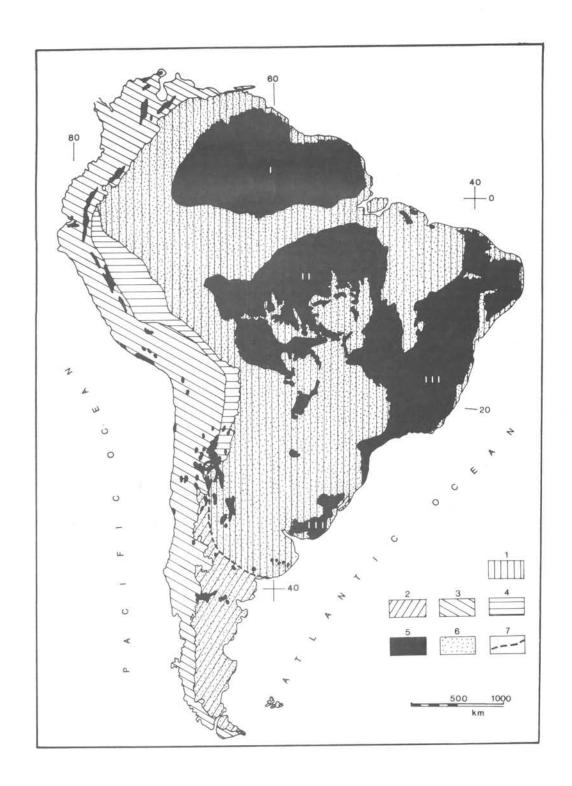


Figure 1 — THE MAJOR GEOTECTONIC UNITS OF SOUTH AMERICA
1 — South American Platform. 2 — Patagonian Platform. 3 — Andean Chain. 4 — Sub-Andean Foredeep. 5 — Brasiliano and older exposed basement, remobilized in the Patagonian Platform and the
Andean Chain; in the South American Platform: Guiana Shield (II), Central Brazil Shield (III), Atlantic
Shield (III) 6 — Phanerozoic sedimentary and volcano-sedimentary covers. 7 — Southern limit of
the South American Platform.

pampeanas, in Argentina (Fig.1).

The basement of the South American Platform is exposed in various massifs and in three shields. The massifs are found in the north of Argentina, in Eastern Paraguay and the central north of Brazil. The shields are the Guiana, Central Brazil and Atlantic Shields. In the last one is included the exposed area of Uruguay and Southern Brazil (Fig. 1)

The sedimentary or volcano-sedimentary covers were formed during the Silurian-Jurassic in orthoplatformal conditions, and since the Upper Jurassic they were formed during a tectono-magmatic reactivation of the platform. The Cisandean Dalle was formed on the Andean edge of the platform, during the Cenozoic. The evolution during Phanerozoic times of the South American Platform was analysed by Almeida (1969) and will not be discussed here.

In addition to these covers, there are those formed in the Upper Precambrian over the oldest areas.

The South American Platform consolidated as a result of the geosynclinal and tecto-orogenic processes which began ca. 1000 m.y. and ceased between the end of the Precambrian and the Cambro-Ordovician, included in the Brasiliano Cycle (Almeida, 1967)

Fig. 2 shows the major geotectonic units of South America.

The Uruaçu Belt (Fig. 2) presumably developed between 1300 and 1000 m.y. in the Uruaçuano Cycle (3).

The regenerations of the Upper Precambrian saved large areas of the formely consolidated platform, which acted as the forelands with relation to the geosynclinal belts and regions evolved since then. These cratons (4) are shown in Fig. 2, as well as the fold belts and regions.

The several indicated units will be decribed in the next chapters.

3. THE CRATONIC AREAS AT THE BEGIN-NING OF UPPER PRECAMBRIAN AND THEIR EVOLUTION IN THIS TIME INTER-VAL

3.1. AMAZONIC CRATON

The Amazonic Craton (Amazonic Platform of Suszcynski, 1970) is the largest unit of the South American Platform. Its eastern border touches on the Paraguay-Araguaia Belt and the western border on the Andean Belt. Its basement is exposed on the Guiana Shield as well as on a large part of the Central Brazil Shield, where it was called Guaporé Craton (Almeida, 1964). Fig. 3

The Amazonic Craton is still little known, mainly as a result of the dense forests and deep weathering. Some studies were realized along rivers and in areas of economic interest,

⁽³⁾ This cycle was originally called Minas-Uruaçuano by Almeida (1968), but the Minas Supergroup showed to be older than 1300 m.y.

⁽⁴⁾ Craton in the used sense means platforms with basement consolidated during pre-Brasiliano times; generally the geosynclinal development finished with the Trans-Amazonic foldings (ca-1800 - 1700 m.y.). This meaning is in accord with that one adopted for the second edition of the Tectonic Map of Europe and adjacent countries (1:2.500.000), as noticed in the Explanatory Note (UNESCO and Academy of Sciences of the USSR, 1973), and for the International Tectonic Map of the World in compilation by the Subcommission for the Tectonic Map of the World.

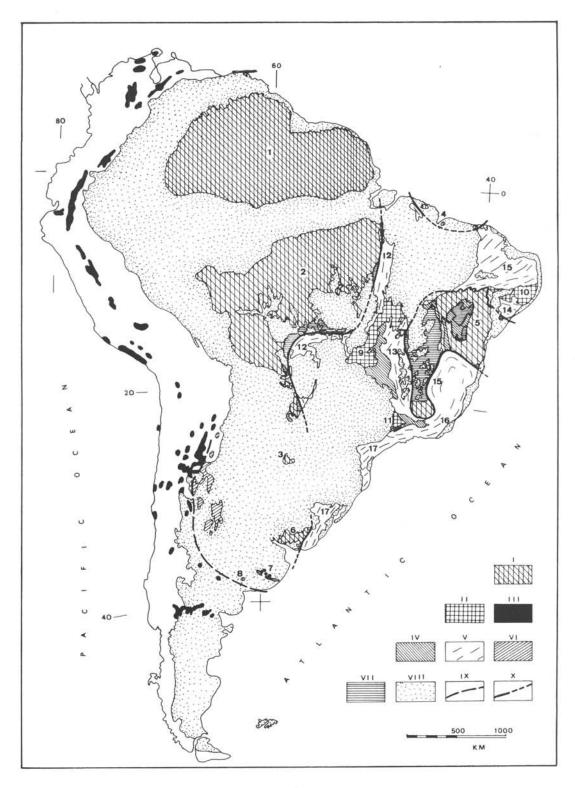


Figure 2 — THE MAJOR PRECAMBRIAN GEOTECTONIC UNITS OF SOUTH AMERICA:

1 — Craton basement expositions: Amazonic Craton in Guiana Shield (1), in western Central Brazil Shield (2) and in Eastern Paraguay (3); São Luis Craton (4); São Francisco Craton (5); Rio de La Plata Craton in Uruguay (6), Tandilia (7) and Sierras Australes (8). II — Major massifs: Goiás Central Massif (9), Pernambuco-Alagoas Massif (10), Guaxupé Massif (11). III — Precambrian massifs remobilized in the Andean Chain and Patagonian Platform. IV — Uruaçu and Espinhaço Fold Belts. V — Fold belts and regions of the Brasiliano Cycle: Paraguay-Araguaia Belt (12), Brasilia Belt (13), Sergipano Belt (14), Araçuai Belt (15), Northeastern Region (16), Southeastern Region (17). VI — Sierras Pampeanas Massifs. VII — Sedimentary covers correlative of the Brasiliano Cycle. VIII — Phanerozoic sedimentary and volcano-sedimentary covers. IX — Southern limit of the South American Platform. X — Craton limit.

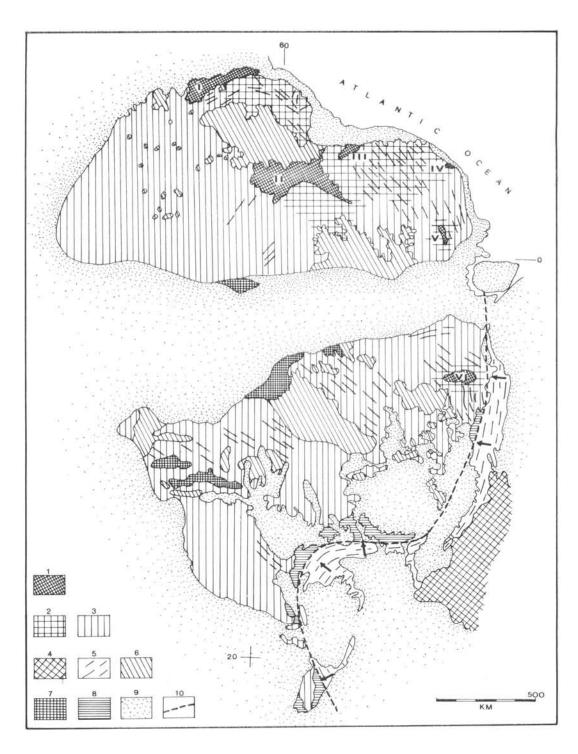


Figure 3 – THE AMAZONIC CRATON

1 – Guriense and Jequié units: Imataca (I), Kanuku (II), Coeroeni-Fallawatra (III), Ile de Cayenne (IV) Rio Falsino (V) and basement of the Grão Pará Group (VI). 2 – Trans-Amazonic areas. 3 – Undifferentiated Pré-Brasiliano areas. 4 – Goiás Central Massif. 5 – Paraguay-Araguaia Fold Belt. 6 – Sedimentary and volcano-sedimentary covers related to Upper Precambrian reactivations. 7 – Sedimentary covers related to the Brasiliano Cycle. 8 – Sedimentary covers correlativa of the adjacent Brasiliano geosyncline. 9 – Phanerozoic sedimentary covers. 10 – Craton border. Arrows indicate vergeces.

with descriptions of stratigraphic sequences and radiometric analyses by K-Ar and Rb-Sr methods. Many synthesis papers are published, the most recent of which are those of Choubert (1974), Singh (1974), Amaral (1974), Issler (1974), Montalvão (1974) and Almeida (1974 a). There are numerous and profound controversies over the stratigraphic correlations and geological interpretations.

The oldest rocks are metasedimentary and metabasic rocks metamorphosed in amphibolite and granulite facies, frequently migmatized and penetrated by granitoid rocks. Their age corresponds to the Guriense (5) and Jequié and form the Coeroeni - Fallawatra (Suriname), Kanuku (Republic of Guiana), Île de Cayenne (French Guiana) and Imataca Complexes, as well as the basement of the Grão Pará Group (Serra dos Carajás, Brazil) and the granulitic rocks of Rio Falsino (Brazil).

Large areas of this region were subjected to geosynclinal evolution in the Middle Precambrian, during the Trans-Amazonic. Sedimentary and volcanic rocks may be found there, which were folded, metamorphosed and penetrated by abundant acidic intrusions. Among the various stratigraphic units, the Grão Pará (Beisiegel et al., 1973) and Amapá Groups (Brazil), Orapu-Bonidoro (French Guiana) and Armina-Rosebel (Suriname) Series, should be mentioned. The Pastora Group (Venezuela) and Barama-Mazaruni Complex (Republic of Guiana) were correlated to the above, but the data of Hurley et al. (1973) seem to indicate that they are pre-Trans-Amazonic materials.

The Trans-Amazonic rocks show ages of 2000 ± 200 m.y. for the metamorphism and many granitoid intrusions. This was followed by the deposition of molassic sediments (Rio Fresco Formation, Brazil; Muruwa Formation, Republic of Guiana; Orapu and Bonidoro, French Guiana; Cinaruco Formation, Venezuela), acid to intermediary volcanism (Surumu, Cuchivero and Iwokrama Formations in the Guianas and northern Roraima, Brazil) and the intrusion of granitoid rocks dated ca. 1800 m.y.

In the Upper Precambrian, the Amazonic Craton underwent reactivations between 1700 and 900 m.y. With the resultant paraplatform conditions molassoid sediments were deposited along with associated acid and intermediate volcanism and granitic intrusions. The sedimentary and volcanic covers have been eroded and are not continuous, nor are observable complete sections, making difficult the stratigraphic study and correlations.

The radiometric datings of these volcanic and intrusive rocks are not yet sufficient. Nevertheless, an examination of the datings shows that at least in the Amazonic Craton exposed in the Central Brazil Shield, the older ages are concentrated in east, while the younger are in the west. There have been some attempts to distinguish the reactivation events in the Platform, and several were proposed, thought not always convincingly.

The stratigraphic sequences suggest that two major events may be considered, with approximate ages of 1700-1400 m.y. and 1300-900 m.y.

⁽⁵⁾ Three major geotectonic cycles and complexes are considered for the evolution of South America during the time preceding the Upper Precambrian. The corresponding metamorphism and granitization epochs have been approximately dated and they was considered for the division of the South American Precambian. They are: Guriense, of more than 3000 m.y.; Jequié, of more than 2600 ± 100 m.y. and Trans-Amazonic, of more than 1800 ± 100 m.y. As their beginning ages are unknown, these denominations are also employed to name the time intervals between the metamorphism and granitization epochs.

The first event is characterized by acid to intermediary lava flows, including restrict molassic intercalations and co-magmatic intrusions. The Sobreiro, Uatuma and Iriri formations in Brazil, seem to have deposited during this period. The molassic continental or marine sediments that cover these units have diverse local designations, like Gorotire, Beneficente, Dardanelos, Mutum-Paraná and Roraima Formations. The latter presents in some locations basic intrusions of 1500-1700 m.y. At times they have been taken as indicators of the end of a reactivation process, but some granites covered by the Roraima Formation seem to be as young as 1490 m.y. (Bellizzia, 1975). Granitic intrusions also exist in that formation (Colvée et al., 1975).

The second event is called Rondoniense Event on the western side of the Central Brazilian Shield (Amaral, 1974), Jari-Falsino on the Brazilian side of the Guiana Shield (Montalvão, 1974), K'mudku in the Republic of Guiana (Barron, 1969), Orinoquense in Venezuela (Martin Bellizzia, 1968) and Nickerie in Surinam (Priem et al., 1971). During this event, molassoid sediments were deposited together with acid to basic effusives and granitic intrusives, many of which are tin-bearing. The Cadiueus, Cubencranquén. Palmeiral, Acari and Amoguijá formations, among others, could be attributed to this event. Cataclastic zones developed in vast regions of the Guiana Shield with formation of breccia and mylonites (the K'mudku Event), as well as regional reheating, responsible for the isotopic rejuvenation which reflects on the radiometric ages.

At the end of the Upper Precambrian, or perhaps already in the Cambro-Ordovician, molassoid sediments were again deposited. They are interpreted as platform correlatives of the Brasiliano Cycle, which covered that area of the interior of the Amazonic Craton exposed in the Central Brazil Shield. The

Prainha, Riozinho do Afrísio and Prosperança formations would be of this type.

Marginal basins of the Paraguay-Araguaia geosyncline were formed at the edge of the Amazonic Craton, south of the 13°S parallel, until the end of the Brasiliano Cycle. The upper miogeosynclinal sequences extended to these basins, with less thicknesses, and has been idiomorphically folded and faulted. These basins extend up to 150 km within the interior of the craton. The oldest deposits of some basins include typical tillites related to the Late Precambrian glaciation that extended over a great region of Brazil and Eastern Paraguay.

As is evident, the oldest events in the Amazonic Craton are not clear, and the sedimentary and volcano-sedimentary covers present problems of interpretation and correlation. Geochronological datings have been of great value, though many are controversial and others have not always been accompanied by an adequate geological study of the analysed samples.

Table 1 tentatively outlines the described evolution of the Amazonic craton.

In eastern Paraguay, the Amazonic Craton's basement is exposed in two small massifs (Fig. 5). They are formed of metasediments and metabasites of amphibolite facies, with intruded granitoids. The age of these rocks were obtained by the K-Ar method (Comte and Hasui, 1971), and although not decisive, they indicate that the rocks are of pre-Brasiliano age and the Amazonic Craton extends to the south at least until 27°S latitude. Rhyolites whose ages correspond to the end of the Brasiliano Cycle (Cambro-- Ordovician) are located over the cratonic rocks, in the Caapucu region. These Caapucu volcanics are associated with granitic intrusions and represent a volcano-plutonism in the Amazonic Craton next to the limit of the Paraguay-Araguaia Belt.

TABLE 1

Age m. y.	Events	Lithostratigraphic units
500 - 1000	Brasiliano	Prosperança, Prainha and Riozinho do Afrisio formations (molassoids). Alto Paraguay Group (molasse).
		Jangada, Escobar, Araras, Corumbá, Bo- doquena, Itapocumi Groups (marginal basins correlative to the Paraguay-Ara- guaia miogeosyncline).
900 - 1300	Reactivation	Cubencraquém, Cadiueus, Palmeiral, Acari, Amoguijá formations (acidic-intermediary effusives and molassoids).
1400 - 1700	Reactivation	Gorotire, Beneficente, Dardanelos, Mutum-Paraná, Roraima formations (molassoids).
		Uatumã, Sobreiro, Iriri formations (acid- intermediary effusives).
1800 - 2600	Trans-Amazonic	Surumu, Kuyuwimi, Iwokrama, Cuchive- ro, Rio Fresco, Muruwa, Orapu, Bonido- ro and Cinaruco Formations (molasses and acid to intermediary effusives)
		Amapá and Grão Pará Groups, Armina-Rosebel, Paramaca, Paramaka and Morowijne Series.
more than 2600	Jequié and Guriense	Barama-Mazaruni, Coeroeni-Fallawatra, Kanuku, Imataca Complexes, the base- ment of the Grão-Pará Group and other nuclei

3.2. SÃO FRANCISCO CRATON

The São Francisco Craton (according to Almeida, 1967) is a unit that has been intensely studied, but the data reflect above all the disperse areas of economic interest.

It was the foreland of the fold belts of the Brasiliano Cycle, located on its borders. Fig. 4. The Caraiba and Jequié Complexes appear on the northeastern part of the craton. The Caraiba Complex (Barbosa, 1970) is formed of granulites, basic rocks and migmatites with basic paleosome. Its structures are complexes, generally trending N-S. Associated granitoids have given ages of 2500-2700 m.y. At approximately the 13°S parallel, the Caraiba Complex gradually passes to the Jequié Complex (Cordani, 1973). The later extends

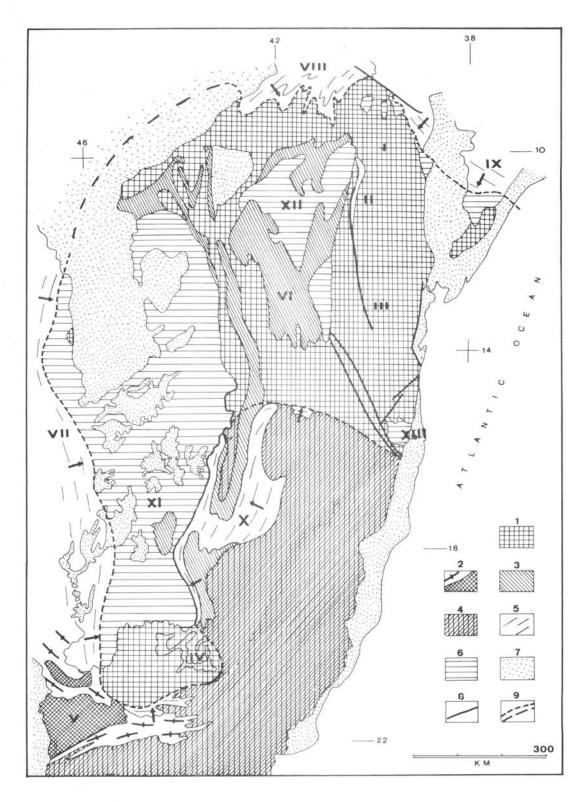


Figure 4 - SÃO FRANCISCO CRATON

1 — Pre-Trans-Amazonic and Trans-Amazonic undifferentiated areas. Caraiba Complex (I) Jacobina Group (II), Jequié Complex (III), Quadrilatero Ferrifero (IV). 2 — Uruaçu Folded Belt and Guaxupé Massif (V). 3 — Espinhaço Belt and related covers on the Diamantina Plateau (VI).4 — Trans-Amazonic areas rejuvenated during the Brasiliano Cycle. 5 — Brasiliano units: Brasilia Fold Belt (VII), Northeastern Fold Region (VIII), Sergipano Fold Belt (IX), Araçuai Fold Belt (X). 6 — Sedimentary covers correlative of the Brasiliano Cycle: Bambui Group in the São Francisco Basin (XI) and in the Salitre-Jacaré Basin (XII) Rio Pardo (XIII). 7 — Phanerozoic sedimentary covers. 8 — Major faults. 9 — Craton limit. Arrows indicate vergences.

to the 16°S parallel (Mascarenhas, 1973) and its granulites have ages around 2700 m.y. and were migmatized at the end of the Trans-Amazonic Cycle (ca. 1800 m.y.).

Irregular bands of schists, quartzites and gneisses, which seem to be the segments saved by the migmatization, appear in these complexes. Only the narrow N-S Jacobina belt almost 220 km long seems to be Trans-Amazonic. It is composed of quartzites and schists of amphibolite facies, with isoclinal folding, faults and overthrusts toward west over the Caraiba Complex.

Migmatites and granitoids of minimum age of 2800 m.y. of the Bação Complex are found in the southern part of the São Francisco Craton (Quadrilátero Ferrífero). This complex is covered by detritic metasediments, itabirites and dolomites, metamorphosed in greenschist and amphibolite facies of the Rio das Velhas Supergroup. Granitoid and basicultrabasic rocks are associated to it. Datings for these rocks show age around 2700 m.y.

The Minas Supergroup covers the Rio das Velhas, unconformably. The former is constituted of a sequence containing banded ironstones over and underneath detritic sequences. The Minas Supergroup is observed in overtuned and faulted synclinoria (Dorr, 1969); the superposed deformations can be attributed to several phases (Barbosa, 1968). The metamorphism was of greenschist and amphibolite facies. The minimum age obtained by Herz (1970) was 1300 m.y., and recent datings (Cordani, umpublished) furnished Trans-Amazonic ages.

The Minas Supergroup is locally covered by folded metasediments of greenschist facies (essentially quartzites) whose geotectonic signifinance is not known (Itacolomi Group). Possibly they may be correlated to the Espinhaço Group.

The situation is more complex in the southeastern region of the São Francisco Craton. There, the Uruaçu and Brasilia Belt end, as well as the Southeastern Folded Region. The lithology was described by Rosier (1965) and Ebert (1968) as represented by gneisses, migmatites, granulites and granites, attributed to the Mantiqueira, Paraiba, Juiz de Fora and Serra dos Órgaos Séries. The datings of Cordani et al. (1973) showed that the rocks are aged 2780 m.y. (Mantiqueira Séries) and 1980 m.y. (Paraiba and Juiz de Fora Series); they were remobilized in the Brasiliano Cycle, and have been migmatized and intruded of granites and pegmatites. The remobilized area seems to correspond to the infrastructure of the Southeastern Folded Region (Hasui et al., 1975a).

Dykes of non-metamorphosed diabase and pyroxenite exist in the northeastern region of the craton; they are intrusives in granulites and with K-Ar ages of 1300 to 1700 m.v. In the eastern region, more than a dozen stocks of alkaline rocks occur (Pedreira et al., 1969) with K-Ar ages of ca. 760 m.y. (Cordani, 1973). There is a special undelineated belt, with one or two hundred kilometers wide, extending from the region at 160S and 42°W coordinates to the southeastern border of the Parnaiba Syneclise. Along this belt, there were isotopic rejuvenation in the Brasiliano Cycle and K-Ar ages of 500-600 m.y. were obtained systematically on rocks with higher Rb-Sr age. It seems to have been simply a termo-tectonic reactivation along the belt, and that it is not an extension of the infrastructure of the Southeastern Folded Region.

The most important feature, however, is the Espinhaço Belt, a N-S one in the central part of the São Francisco Craton, extending over than 2200 km. Detritic metasediments, above all quartzites and phyllites, are found there with hundreds of meters in eastern part and thousands meters in western part. The sedimentation had frequent repetitions of environmental conditions, and the stratigraphic subdivisions and correlations are difficult.

A sequence at the meridional end of the belt (Espinhaço Group) shows folding of intermediate-type and a low-degree metamorphism. These characteristics are also observed in Diamantina Plateau (Chapada Diamantina Group), which is located in the central--northern region of the craton. The same sequence in the central and northern portions of the belt (Santo Onofre Group), shows isoclinal linear folding and intense faulting and its metamorphism is more intense toward the west, reaching greenschist facies paragenesis. Acid volcanic rocks occur in the sequence, and basic dykes are common as well. Vergences seem to turn towards the west, but in the region of western Diamantina Plateau, it turns to east.

These units cover the Caraiba Complex and are covered in turn by the Bambui Group, with angular unconformities. They was initially related to an Espinhaço Cycle (1800 - 1300 m.y. Ferreira, 1972). However, the Chapada Diamantina Group (Brito Neves, 1968) is correlated to the Santo Onofre Group (Schobbenhaus, 1972) which metasediments and volcanic rocks gave a metamorfism age of 1000 ± 100 m.y. (Rb-Sr isochron, Brito Neves, to be published). This dating may be attributed to the Uruaçuano Cycle, and, so, the possibility of an extension of the Uruaçu Belt to the Espinhaço Belt would not be rejected.

The Espinhaço Ridge was associated to a miogeosyncline by Pflug et al. (1969). In the northern region, this miogeosyncline should contour a presumed massif at Diamantina Plateau (Lençois Craton). Moreover, they considered the Quadrilatero Ferrifero as an extension of the Espinhaço miogeosyncline and, in the eastern region, they supposed the existence of an eugeosyncline.

The São Francisco Craton presents sedimentary covers of the Bambui Group, and of Mesozoic and Cenozoic ages. The Jequitaí Formation of Minas Gerais State and the Bebedouro Formation of Bahia State are homologous and have typical tillites, wich represent deposits of continental glaciers related to the Upper Precambrian glaciation. At least two tillite levels was recognized. A thin varvite deposit is known between them in the Brumadinho quarry (Cabral Ridge, Minas Gerais) and pavements with striations and grooves produced by the ice exist at Agua Fria Ridge (South of Jequitaí, Isotta et al., 1969; Ponçano and Paiva, 1975) and at Cabral Ridge.

The Bambui Group which extends over the craton, is an extension of the Brasilia, Sergipano and Northeastern upper geosynclinal units. It covers a vast area to the west of the Espinhaço Ridge, where it was not appropriately attributed to the "São Francisco Basin". To the east from Espinhaço Ridge, covers the Chapada Diamantina Group and was attributed to the "Salitre-Jacaré Basin". The minimum extension of that cover is 420.000 km2 in both "basins". The thickness does not exceed 1000 m, and almost all of the Brasilia miogeosynclinal formations are present, with less thickness and some faciological variations. The deformations of this cover are idiomorphic. The only linear folding areas are located on the borders of the craton turned towards the Brasilia miogeosyncline, and in the region bordering the Espinhaço Ridge. To the east of the Espinhaco, there are even isoclinal folds, with E-W trending, and axial planes dipping towards the north. This occurs in narrow belts, separated by undeformed zones. The general metamorphism is null or of very low degree, but in folded zones it reaches greenchist facies.

Table 2 outlines the discribed evolution of the São Francisco Craton.

TABLE 2

Age m.y.	Events	Lithostratigraphic units
500 - 1000	Brasiliano	Três Marias Formation (molasse) Bambui Group (platform cover correlative to the geosynclinal units)
500 - 800	Reactivations	Alkaline intrusions (ca. 680 m.y.) Isotopical rejuvenated belt (500-600 m.y.)
1300 - 1000	Uruaçuano	Espinhaço, Chapada Diamantina, Santo Onofre Groups (metamorphism ca 1000 m. y.) Itacolomi Group (?)
1300 - 1700	Reactivations	Basic and ultrabasic intrusions.
1800-2600	Trans-Amazonic	Minas Supergroup, Paraiba and Juiz de Fora Séries (?) and Jacobina Group
2600 - 3000	Jequié	Mantiqueira Series, Rio das Velhas Supergroup and Jequié-Caraiba Com plexes
more than 3000	Guriense	Bação Complex and other nucle

3.3. SÃO LUIS CRATON

The São Luis Craton (Almeida, 1967; Hurley et al., 1967) is located at the central northern border of the South American Platform. It is almost entirely covered by the sediments of the Parnaiba Syneclise and small meso-cenozoic basins. The basement is exposed in small massifs and seems to be formed of metasediments of amphibolite facies, with migmatization and intrusion of granites. The eastern massif (Granja Massif, Brito Neves, 1975) represents the craton's border neighboring the Northeastern Fold Region. The availlable datings are of 1850-2470 m.y. (K-Ar). Although 2000 ± 200 m. y. figures predominate, it is not excluded the possibility of pre--Trans-Amazonic age.

3.4. RIO DE LA PLATA CRATON

The Rio de La Plata Craton (Almeida et al., 1971) is almost entirely covered of sediments of the Paraná Syneclise and post-Paleozoic basins. Its basement is exposed in three regions: southeastern Uruguay, Tandilia and Sierras Australes in Argentina. Fig. 5.

In Uruguay, Ferrando and Fernandez (1971) distinguished three belts of metasediments of greenschist and amphibolite facies. These were separated by migmatitic belts with granitic intrusions. The structures trend E-W with variations to N70E. The ages obtained for them are 2000 ± 200 m.y. Only one granite intrusion at north of Montevideo shows 560 m.y. and it is attributed to the influence of the Brasiliano Cycle

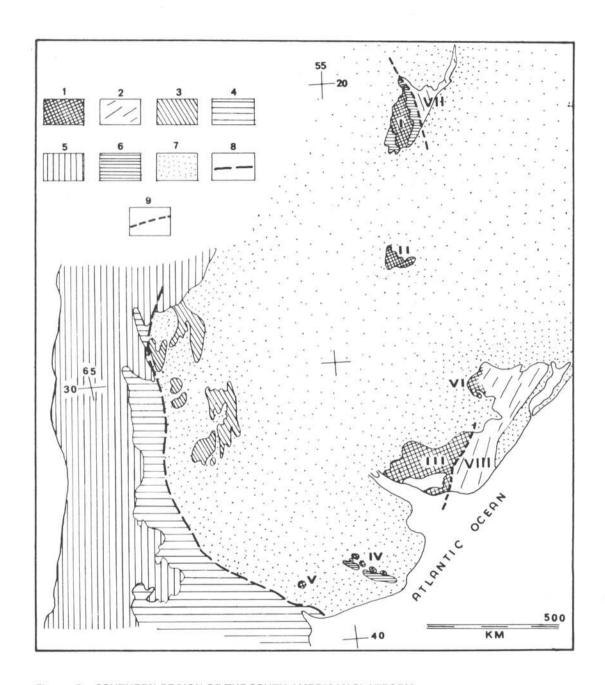


Figure 5 – SOUTHERN REGION OF THE SOUTH AMERICAN PLATFORM

1 – Craton basement expositions, Amazonic craton: Apa River (I) and Eastern Paraguay massifs (II) Rio de La Plata craton: Uruguay (III). Tandilia (IV), Sierras Australes (V) and Rio Grande do Sul (?) (VI).

2 – Fold belt and region of the Brasiliano Cycle: Paraguay-Araguaia Belt (VII), Southeastern Region (VIII). 3 – Sierras Pampeanas massifs. 4 – Patagonian Platform. 5 – Andean Chain. 6 – Sedimentary covers correlative of the Brasiliano Cycle. 7 – Phanerozoic sedimentary and volcano-sedimentary covers. 8 – Southern limit of South American Platform. 9 – Craton border.

at the border of the craton.

The relation between the Rio de La Plata and Amazonic Cratons is hidden under the sedimentary cover, though they may possibly be parts of only one large unit.

The mountains that stand out in the Tandilia region's quaternary plain are formed by gneissas, migmatites and granitoids whose age is 2160 ± 60 m.y. (Halpern, 1972). Amos et al. (1971) described sandstones and stromatolitic limestones (La Tinta Group), covering the plutono-metamorphic basement. These rocks represent a platform cover of the Brasiliano Cycle, similar to the Bambui Group.

Granites and associated rhyolites occur at the Sierras Australes, with Brasiliano and pre-Brasiliano ages (Amos et al., 1971; Halpern, 1972). These are the most meridional of the Rio de La Plata Craton's basement.

4. UPPER PRECAMBRIAN FOLD BELTS

4.1. URUAÇU BELT

The Uruaçu Belt developed between the Amazonic and the São Francisco Cratons (Fig. 6). It is formed of metasediments and metabasites of high greenschist and amphibolite facies of high pressure type of metamorphism. These rocks are included in the Araxá Group, with thicknesses exceeding 1500 m. The folding is of linear type, trending parallel to the axis of the belt. The vergence turns towards the São Francisco Craton. The pre-tectonic magmatism occurred in the inner part of the belt, generating several small basicultrabasic intrusions. This peridotitic belt shows Cr, Ni and asbestos mineralisations. The

sintectonic and post-tectonic acid magmatism was very discrete, forming small bodies along the inner zone of the belt.

Certain problems arise with no solutions at moment. The first one is with respect to the borders of the Uruaçu Belt. Traditionally, it was considered to be formed essentially by micaschists; gneisses and migmatites are thought to be pre-Uruaçuano. However, these rocks show gradual transitions. Angular unconformities were identified locally, between the two types of lithology, but this is not rule even in the Araxá Group type-area. Thus, it is sometimes difficult to delineate the border between the Uruaçu Belt and the Goiás Central Massif without a carefull mapping.

The eastern limit would be a thrust fault that carried the Araxá Group over the Brasilia Belt's units. The existence of that fault has not been proved, althought there may be local thrusts. The Araxa Group looks like to pass gradually to the metamorphites of the Brasilia Belt; as a result, the border between the two units is not easely marked.

The available datings of the Uruaçu Belt (Hasui and Almeida, 1970) are not conclusive. The K-Ar figures indicate that the Brasiliano Cycle rejuvenated the Uruaçuano rocks, but there are significant results of 1000 m.y. which would correspond to a minimum age for the metamorphism. From the other side, some intrusive granites in the Central Massif of Goiás furnish a reference Rb-Sr isochron of 1400 m.y., which would indicate a magmatic event in the massif immediately preceeding the Uruaçuan regeneration. Thus, the aproximate figures of 1300 and 1000 m.y. could corresponde to the limits of the regeneration and tecto-orogenic evolution of the Uruaçuano Cycle (6).

⁽⁶⁾ Recent Rb-Sr isochron age determinations confirm the 1000 m,y. age for the metamorphism of the Araxá Group 'Hasui and Almeida, in press).

The structures of the Uruaçu Belt show deviations in the central region, adapted to the Pirenópolis structural feature. This is a N6OW trending lineament, with structural meaning not yet understood. In the northern block, the structures have a general SSW trend, but they deviate gradually to N6OW near the Pirenopolis feature. In the southern block the structures have a N45W trend and also show a deflection to N6OW.

In the southern part of the São Francisco Craton, the Andrelândia Series (Ebert, 1956) represents the extension of the Uruaçu Belt. It is formed of detritic sediments, arkosic at the base, with some associated limestones. The metamorphism of high pressure type was of greenschist and amphibolite facies and its intensity increases from N to S and W to E. Folding was intense with vergence towards the N.

The Andrelândia Series seems to branch off, with one branch extending towards SW (Itapira Group). The two branches are separated by the triangular Guaxupé Massif. Its western border is covered by the Paraná Syneclise sediments. This massif is constituted by granulites, migmatized and intruded by granites. The structures have NW trends, and a superposed NE trend exists in part (Oliveira and Alves, 1974, Oliveira, 1973). The northeastern border of the massif is concordant with the structures of the Uruaçu Belt, but in the southeastern edge their NW structures are truncaded at right angle by the Jacutinga transcurrent fault (Ebert, 1974), through which the massif contact the SW trending Uruaçu branch (Itapira Group).

In this fault zone, it has been recognized a molassic deposit (Eleutério Group, Ebert, 1974) which seems to be related to the Brasiliano Cycle.

4.2. PARAGUAY-ARAGUAIA BELT

The Paraguay-Araguaia Belt evolved on the eastern edge of the Amazonic Craton (Fig. 6). It has a curved form and extends over 3200 km, disappearing under the Paraná and Amazon Syneclises sediments.

In the central region of Brazil the belt is covered by modern sediments (Bananal Island). This resulted in the independent development of studies on the southern and northern segments of the belt.

Almeida (1968) distinguished two phases of miogeosynclinal evolution in the meridional segment. The first one produced flyschoid sediments of the Cuiabá Group, which were folded and metamorphosed. The second corresponds to the sedimentation of a marine regression conglomerate and glacial-marine deposits, which total over 1000 m of thickness (Jangada and Escobar Groups). The upper unit is a carbonate sequence with more than 2000 m of thickness (Araras, Corumbá, Bodoquena and Itapocumi Groups), with 1000 m of pelitic rocks at the top. Stromatolitic structures are present in the Corumbá limestones.

These units exhibit metamorphism of greenschist facies and folding of holomorphic-type trending parallel to the belt axis. The vergence turns towards the Amazonic Craton. The known magmatic intrusions are restricted to the inner part of the belt; they are granitic post-tectonic stocks aged of 500 m.y.

The final stratigraphic unit corresponds to molasse deposits (Alto Paraguay Group), accumulated in a foredeep 800 km long. It lies over the Amazonic Craton's cover and partly extends to the fold belt in its curved area. The sediments possibily reach 5000 m of thickness and are of clastic nature accumulated in a transitional environment. At the top they are continental. (Almeida, 1974b). The

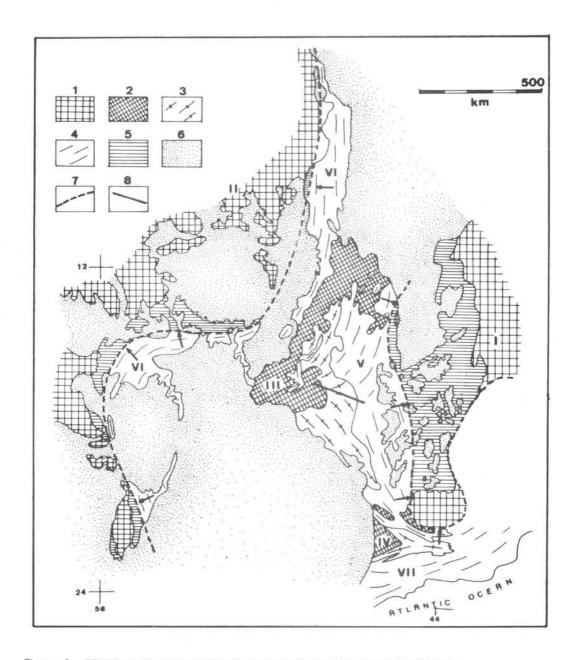


Figure 6 – CENTRAL BRASILIAN REGION OF THE SOUTH AMERICAN PLATFORM
1 – Cratons: São Francisco (1) and Amazonic (II). 2 – Massifs: Goiás (III) and Guaxupé (IV). 3 – Uruaçu Fold Belt. 4 – Fold belts and region of the Brasiliano Cycle: Brasilia (V), Paraguay-Araguaia (VI), Southeastern (VII). 5 – Sedimentary covers correlative of the Brasiliano Cycle. 6 – Phanerozoic sedimentary and volcano-sedimentary covers. 7 – Craton border. 8 – Pirenópolis structural feature. Arrows indicate vergences.

Alto Paraguay Group shows holomorphic folding only in the farthest area from the cratonic border, as well as very low grade of metamorphism.

The units of second phase of geosynclinal sedimentation and the molassic deposits partially covers the Amazonic Craton. One occurrence should be mentioned: the deposition of the Jacadigo Group occurred in a basin on the edge of the craton at the end of the Brasiliano orogenesis, at the Corumbá (Brazil) and Mutum (Bolivia) regions. This unit is formed of arkoses at the base, and of alternating layers of ferruginous jaspilite, hematite and cryptomelane, with intercalations of clastic sediments.

In the northern segment, Almeida (1974c) described the Tocantins-Araguaia geosuture. The Brasiliano regeneration permitted the intrusion of several basic and ultrabasic bodies, as well as a volcanism of basic composition. These magmatic rocks occur in a N-S belt of tens kilometers of width and 500 km of extension. The geosuture also allowed the arrival of geosynclinal conditions to the east.

The Tocantins Group accumulated in this regenerated zone, beeing constituted of pelitic sediments transformed in greenschist facies. It shows linear folding, trending N-S and with vergence towards the Amazonic Craton. The Tocantins Group is correlated to the Cuiabá Group.

Eastward, the Tocantins Group shows gradual transition to rocks of high greenschist and amphibolite facies, which was not appropriately correlated to the Araxá Group. It was named Estrondo Group (Hasui et al., 1975b), and would corresponds to the filling of the inner zone of the geosyncline. Its folding is of linear type, trending N-S, and the vergence is towards W. Migmatization and granitoid intrusions occurred in the eastern part. The

Estrondo Group extends to the South, bordering the Bananal Island (Fig. 6), but its continuation under the Paraná Syneclise is not known.

4.3. BRASILIA BELT

The Brasília Belt was formed at the western and southern border of the São Francisco Craton in the Brasiliano Cycle, and extends over 1100 km (Fig. 6).

Miogeosynclinal conditions with deposition of medium and fine-grained detric sediments occurred with the regeneration (Canastra and Araí Groups). This was followed by the accumulation of the Bambuí Group, which is formed of psammites at the base (Paranoá Formation), limestones, dolomites and pelites (Paraopeba Formation), at the top. These units, more than 3000 m thick, show linear folding and thrust faults. The vergence is turned towards the São Francisco Craton. The metamorphism was weak, not exceeding the low greenschist facies. No evidences of magmatism are known in connection with the evolution of the Brasilia Belt.

To the south of the craton, Ebert (1968) gave the name São João del Rei Group to the clastic sediments and limestones, metamorphosed in greenschist facies. It shows linear folding and vergence towards the north. This unit represents the extension of the Brasilia Belt and, around the 449 W meridian, it disappears.

The Bambui Group is trangressive over the craton, as described above. Near Sete Lagoas, Marchese (1974) described stromatolites of the Gymnosolenida Supergroup and Cloud and Dardenne (1973) recognized Conophyton of Vazante region.

The upper sedimentary unit is represented by molasses of the Tres Marias Formation which filled the marginal Pirapora basin, partially over the craton's cover (Bambuí Group) and partially over the folded zone in the west Minas Gerais.

The evolution of the Brasilia Belt compared to that of the Paraguay-Araguaia Belt shows perfect analogy (Almeida, 1968).

The mineral resources of the Brasilia Belt are in the Bambui Group, with the marked presence of sedimentary phosphates, and Pb-Zn deposits of singenetic origin and remobilized towards fault zones.

The Brasilia and Uruaçu Belts are separated from the Paraguay-Araguaia Belt by the Goiás Central Massif (Fig. 6). This unit has heterogeneous composition. Basic gneisses, kinsigites, charnockites and granulites appear on the eastern part, with ages exceeding 2600 m.y. On the rest of the massif there are intensily migmatized metasediments of amphibolite facies, with apparent Trans-Amazonic age (Hasui and Almeida, 1970). All these lithologies are grouped on the name Goiano Basal Complex (Almeida, 1968).

Three large basic-ultrabasic massifs stand out in the eastern part of the complex: the Cana Brava, Tocantins and Barro Alto massifs. They are elongated, with up to 3000 km², and are characterized by a petrographic zoning, with the zones parallel to each other and deeping westward. Ni, Cr, Cu and asbestos mineralizations have been described there (Berbert, 1970). Their K-Ar ages vary from over 3000 to 600 m.y., indicating that they are very ancient massifs, rejuvenated in subsequent events.

The Goaiano Basal Complex was affected by the younger tecto-orogenic cycles, undergoing fracturing, diaphtoresis, isotopic rejuvenation and some granitic intrusions (Ferreira, 1972).

The Goiano Basal Complex structures trend generally N3OE, and show some influence of the Pirenopolis feature. The Barro Alto massif is inflected and has a boomerang shape.

In the central southern part of the

Massif, at Serra Dourada, Danni et al. (1973) recognized two stratigraphic units over the Goiano Basal Complex. The first one is composed of metasediments of greenschist facies (quartzites, schists and phyllites), with about 300m thickness. It is gently folded and covers unconformably the second unit, which includes schists, gneisses and migmatites and is correlated with the Araxá Group. It shows many little basic-ultrabasic intrusions. It seems that the Araxá Group has had extension till the Serra Dourada region. The upper unit may be interpreted as a cover correlative of the Brasiliano Cycle, constituted over the central massif.

The Goiás Central Massif was part of the Amazonic Craton during the Uruaçuano Cycle. During the Brasiliano Cycle, it became an axial zone of the divergent polarities of Paraguay-Araguaia and Brasília Belts.

4.4. SERGIPANO BELT

The regeneration of the northeastern part of the São Francisco Craton allowed the development of the Sergipano Belt. (Fig7) Its limits are the craton and the Pernambuco-Alagoas massif (Brito Neves, 1975). The central and eastern portions of the belt are covered by meso-cenozoic sediments.

During the geosynclinal stage (Propria' Geosyncline, Humphrey and Allard, 1969), an outer and an inner zones developed, separated by a geanticline (Brito Neves, 1975).

In the outer zone, adjacent to the São Francisco Craton, the sedimentation had a miogeosynclinal character, and includes a lower terrigenous (Itabaiana, Jacarecica, Capitão and Palestina Formations), a carbonate (Jacoca, Olho d'Água formations), an upper terrigenous and a molassic sequences. The latter appears in a graben over the geanticlinal zone (Juá Formation), as well as in a foredeep (Estância Formation) inserted in part over the cratonic area and in part over the folded zone.

In the inner zone, the sedimentary sequence is more complex, with quartzites (Santa Cruz Formation), followed by medium and fine immature clastics, with some intercalations of limestones.

Metamorphism in these sediments was of greenschist facies in the outer zone and of amphibolite facies in the inner one. It was of low-pressure type. Migmatites are found in the inner zone, adjacent to the Pernambuco-Alagoas Massif.

In the geanticline some basement segments are exposed, more or less reworked, as well as in the nucleus of domic structures found in the outer and inner zones.

The linear folding developed during the Brasiliano Cycle trends NW-SE and the vergences are towards SW in the outer zone and towards NE in the inner zone, the geanticline beeing the axial zone of divergence. In the western part of the Sergipano belt, this divergence is not observed; in both zones, the vergence turns to SW.

The basic-ultrabasic as well as the acid sintectonic magmatism was very discrete in the belt, restricted to the inner part.

The outer belt's units extend over the São Francisco Craton, where they show discontinuous folding and metamorphism restricted to the folded areas. The covers have been referred as Bambuí, Miaba and Canudos Formations.

Mineral resources are scarce in the Sergipano Belt, limited to the internal zone. They may be summarized as asbestos related to carbonated intercalations, magnetite and vanadium perhaps associated with ultrabasic rocks, and minerals of complex pegmatites (beril, columbite, lepidolite, lithiophillite).

4.5. ARAÇUAI BELT

Almeida (in preparation) proposes the name Araçuaí for the fold belt at the southeastern edge of the São Francisco Craton, Fig. 4. It has an extension of more than 500 km and is related to the Brasiliano Cycle.

After the consolidation of the Espinhago Belt at about 1000 m.y., new miogeosyndinal conditions developed in the region and the deposition of the Macaubas Group detritic sediments occurred probably with more than 2000 m thickness. In the best known zone. at the southern part of the belt, this group has quartzites and conglomerates of the Califorme Formation (Karfunkel and Karfunkel. 1975) at the bottom and conglomeratic metagreywackes of the Terra Branca Formation at the upper part. These metagreywackes with maximium thickness of 250 m represent glacial--marine deposits (Hettich, 1975) related to the Late Precambrian glaciation. The marine drifts correspond to the tillites of the Jequitai Formation, known over the São Francisco Craton. The Bambuí Group, which covers the foreland located to the west from the fold belt, probably has a synchronous sedimentary equivalent in the upper part of the Macaubas Group.

The metamorphism of the Araçuaí Belt shows polarity, increasing from the craton border and reaching the amphibolite facies, with kyanite. Granite intrusions are present, and volcanic rocks are known in the upper part of the Macaubas Group (Gorlt, 1972).

The Araçuaí Belt shows holomorphic folding trending parallel to the craton edge, with vergence turned towards it. South of 182S latitude, a great system of thrust faults raised a portion of the basement setting it over the craton cover (Bambuí Group). So, in this region the Macaubas Group has been eroded.

Towards the Atlantic coast, the inner tectonofacies of the Brasiliano geosyncline are exposed. They are not yet well studied and the relationships with the Southeastern Fold Region are not known.

The structures of the Araçuaí Belt at 169S latitude turn to ESE. Although deeply eroded and greatly covered by cenozoic sediments, they are recognized in windows till the coastal region. In this region they form the Salobro Formation of the Rio Pardo Group (Pedreira et al., 1969). The upper portion of this group is formed by detritic carbonate beds, accumulated in a basin next to the craton edge; these beds are equivalent of the Bambuí Group. Radiometric datings (Cordani, 1974) indicate age of 630 + 170 m.y. for them.

4.6. GURUPI BELT

Metasediments of greenschist facies are exposed along the Gurupi and Guamá rivers in the north central region of Brazil. Outside these valleys, they are covered by sediments of the Parnaiba Syneclise.

They show NW trending structures and the contact with the migmatites of the São Luiz Craton is by faults.

Hurley et al. (1967) obtained K-Ar ages of 600 ± 60 m.y. and associated these rocks to the Gurupi Belt, developed around the São Luis Craton in the Brasiliano Cycle. Actually, the significance of those ages is not yet clear, because similar figures were obtained from the migmatites atributed to the craton.

If the existence of this belt is still uncertain, so are the correlations with the Paraguay-Araguaia Belt or with the Northeastern Fold Region.

5. UPPER PRECAMBRIAN FOLD REGIONS

5.1 NORTHEASTERN FOLD REGION

The Northeastern Fold Region is the name here given to the unit formerly known as the Caririana or Eastern Northeast Fold Region. It is limited by the Parnaiba Syneclise, the São Francisco Craton, the São Luis Craton (Granja Massif, Brito Neves, 1975) and Pernambuco-Alagoas Massif. (Fig. 7).

Its observable structure is more complex than that of the Southeastern Region, because it is composed of several fold systems separated by median massifs and geanticlines, which show parts of the pre-Brasiliano basement.

The entire fold region is fragmented by enormous deep and ancient faults, reactivated in the Brasiliano Cycle, mostly with transcurrent character. The fault movements markedly influenced the design of the Brasiliano structures. Some of the faults border the fold systems and others lie within the geotectonic units of the fold regions. The most important are the Pernambuco and Paraiba Faults, trending E-W. They had mainly dextral transcurrent movements and limit the so-called Transversal Zone (Ebert, 1967).

The median massifs generally have poligonal shapes, elongated parallel to the fold system. They are formed of gneisses, migmatites and granitoid rocks, whose complicated structures are due to the policyclic evolution. Brasiliano migmatites of early consolidation appear in some median massifs. Datings show Trans-Amazonic and Jequié ages for the older nuclei.

The geanticlines are structural highs of lesser importance, and like the median massifs show an important incidence of granitoid intrusions.

The folded systems have oval, rhombic

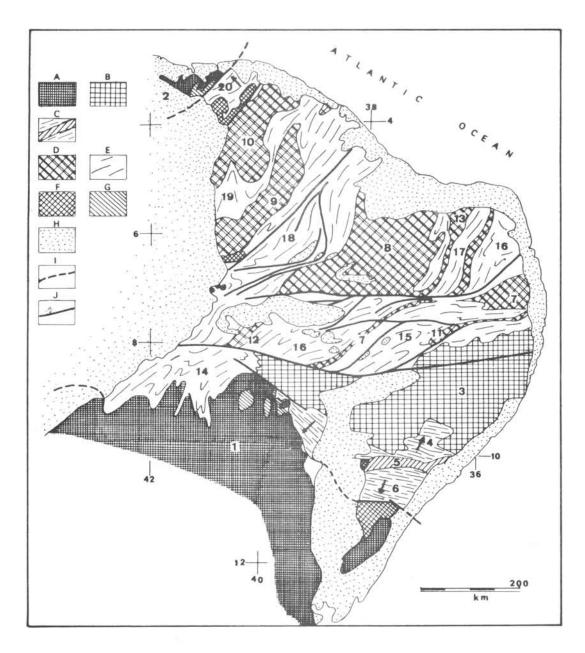


Figure 7 – NORTHEASTERN REGION OF THE SOUTH AMERICAN PLATFORM
A – São Francisco (1) and São Luis (2) Cratons. B – Pernambuco-Alagoas Massif (3). C – Sergipano Fold Belt: inner zone (4), geanticline (5) and outer zone (6). D – Northeastern Fold Region Median massifs: Teixeira (7), Rio Piranhas (8), Troia (9), Santa Quitéria (10). Geanticlines: Camalau (11), Nova Floresta (12), Acari (13). E – Northeastern Region Fold Systems: Riacho do Pontal (14), Pajeu-Paraiba (15), Piancó-Alto Brigida (16), Seridó (17), Jaguaribe (18), Curu-Independência (19), Médio Coreau (20). F – Molasse basins of the Brasiliano Cycle. G – Sedimentary covers correlative of the Brasiliano Cycle. H – Phanerozoic sedimentary covers. I – Craton limit. J – Major faults. Arrows indicate vergences.

and linear shapes, always more or less sigmoidal, reflecting transcurrent fault movements.

The sedimentary fillings of the geosyndinal region included: a lower terrigenous sequence, mainly psammitic (Caicó, Equador, Cabrobó, Parelhas and other groups), an intermediary carbonate sequence with fine detritics associated (Quixaba Formation), and an upper terrigenous pelitic sequence, essentially pelitic, with some associated psammites and limestones (Salgueiro, Seridó, Cachoeirinha Groups).

The regional metamorphism is of greenschist and amphibolite facies of low to medium pressure-type. Migmatization occurred in the lower stratigraphic level.

Linear foldings are observed in the folded systems, with undefined vergences. The direction of the structures vary greatly, with sinuosities introduced by fault displacements. Nevertheless, the general trend is NE.

Basic magmatism occurred in all the phases of the fold region evolution, always very poorly. The acid magmatism is the most notable; Almeida et al. (1967) and Brito Neves and Pessoa (1974) described and classified the various types of bodies. The most abundant are the sintectonic batoliths aged of 650 ± 30 m.y. There are also late-tectonic bodies of 540 ± 25 m.y. and post-tectonic of 460 - 510 m.y. These values are furnished by numerous K-Ar and Rb-Sr datings.

Molasse deposits occur in small faultbasins, with associated effusive acid and basic rocks. The sequences reach 3000 m thickness.

With respect to mineral resources, the deposits are associated to the pegmatite provinces of Seridó and Jaguaribe, with beryl, spodumene amblygonite, tantalite-columbite and cassiterite. Scheelite, associated to wol-

framite and molybdenite, are also found in the Seridó Fold System and in Rio Piranhas Massif.

5.2. SOUTHEASTERN FOLD REGION

The Southeastern Fold Region is located on the Atlantic edge of the continent, from Uruguay to the 16°S approximately (Fig. 8). The name is proposed to substitute the designation Ribeira Fold Belt.

The fold region, at south of the 21°S parallel, is largely covered by the Paraná Syneclise sediments. However, in the exposed basement three fold systems separated by two median massifs are identified (Hasui et al., 1975a).

The fold systems are constituted of geosynclinal sequences, diversely named in different regions (Açungui Group in the Apiaí System, the Brusque, Porongos and Lavalleja Groups in the Tijucas System and Rocha Group in the Eastern Uruguay System). In the best studied areas, it has been distinguished a lower terrigenous unit, with pelites, psammites and limestones at the top, and a upper terrigenous unit. These rocks show metamorphism in greenschist and amphibolite facies, of low to intermediate pressure type series, including the devellopment of migmatization process.

The folding was intense, with axis trending N30E. The vergence is not clearly defined, turning to both senses. The pre-tectonic magmatism was basic and very poorly developed. The sintectonic magmatism, by the other hand, formed great number of large granitoid batholits, with age of ca. 600 m.y. and high affinity for the median massifs.

The median massifs are formed of ancient nuclei of Middle and Lower Precambrian ages, like those dated by Girardi et al. (1974) and Minioli (1972). They are constituted of granulites, migmatites and basic-ultrabasic rocks.

These nuclei are contoured by migmatites, generated in the Brasiliano Cycle. In the Pelotas Massif only this kind of rocks has been recognized till now.

Several small molasse basins have been formed in the final stage of evolution. They are located on the folded systems and at their borders and received molassic sediments and acid to intermediate flows, with thickness up to 5000 m. The lower molasses are folded (Maricá and Camarinha Formations), while the upper ones show only block-tilting due to faults (Almeida, 1969).

Granitic intrusions are formed during the orogenesis or the stage of transition. They are small, post-tectonic bodies with age 500 ± 50 m.y., as inferred from the results of Cordani et al. (1974) and Cordani and Kawashita (1971).

Between the parallels of 21 and 24°S, the Southeastern Fold Region is characterized by a block structure, with several deep and ancient faults. The system of faults is only partially known, but is was reactivated in the Brasiliano Cycle, mainly in the Cambro-Ordovician, with transcurrent movements with a regional dextral slip. The Apiaí System and the Joinvile

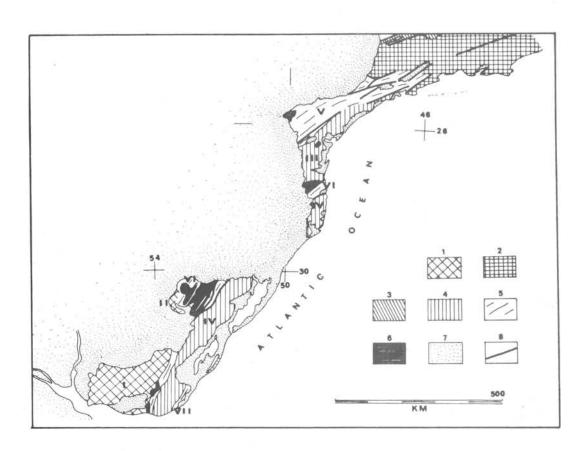


Figure 8 – SOUTHEASTERN FOLD REGION
1 – Rio de La Plata Craton: Uruguay (I) and Rio Grande do Sul (?) (II). 2 – Pré-Uruaçuano areas, remobilized during the Brasiliano Cycle. 3 – Uruaçu Fold Belt. 4 – Southeastern Region Median Massifs: Joinvile (III) and Pelotas (IV). 5 – Southeastern Region Fold Systems: Apiai (V), Tijucas (VI) and Eastern Uruguay (VII). 6 – Molasse basins of the Brasiliano Cycle. 7 – Phanerozoic sedimentary and volcano-sedimentary covers. 8 – Major faults.

Massif structures show deflections from the regional N30E to N60E as they approach the block-structured zone.

The western blocks are formed by metasediments of greenschist and amphibolite facies (São Roque Group), with many sintectonic granitoid intrusions. The eastern and northern blocks are constituted by rocks of amphibolite and gran lite facies, with certainly pre-Uruaçuano ages, migmatized and intruded by granitoids during the Brasiliano Cycle. These lithologies has been described by Wernick (1967) and Ebert (1968) and included in the Amparo and Paraiba Groups. So, the blocks show Brasiliano units as well as remobilized older rocks. The structures in the blocks show various directions, predominating a N60-70E trend. These units extend till the southern border of the Uruacu Belt and the limits are at least in part by faults. At the Jacutinga Fault Zone there is the molassic Eleutério Formation, related to the Brasiliano Cycle.

To the north of 21° S parallel, the exposed rocks are of Trans-Amazonic and older ages, remobilized during the Brasiliano Cycle (Cordani et al., 1973; Cordani, 1973). That area seems to correspond to the exposed infrastructure of the Southeastern Fold Region. The structures generally trend NNE, except in the part near the faulted-block region, where they inflect to N60E. The limit of remobilized area is not yet defined.

With respect to mineral resources, the Southeastern Fold Region has Pb-Zn deposits in the Apiai System, Au and Cu in the molasse basins and in the Apiai System, and complex pegmatites with Sn, W, and Li-bearing minerals.

6. THE PRECAMBRIAN IN THE ANDEAN CHAIN AND IN THE PATOGONIAN PLATFORM

The Southeastern Fold Region borders the Rio de La Plata Craton in Uruguay and disappears under the Atlantic Ocean. As will be shown below, it presumably returns and penetrates the continent through the Colorado River valley (Argentina).

In Sierras Australes, post-tectonic granites occur (Quartino and Villar-Fabre, 1967), with a K-Ar age of 575 ± 10 m.y. (Halpern et al., 1972). The granites are intrusive in a metamorphic basement in which occur rhyolites recently dated by Rb-Sr with 671 ± 35 m.y. (Varela and Cingolani, 1975). This plutono-volcanic magmatism may be compared to that of Caapucu in Eastern Paraguay. These rocks at Sierras Australes are covered by folded Paleozoic sediments, considered as a platform cover, possibly filling an aulacogene (Harrington, 1970), and deformed in the Mesozoic.

The Pre-Cordillera and the Cordillera Frontal (Province of Mendonza, NW Argentina) expose part of the Sierra Pintada System, formed by the San Rafael Block and by the Mendocino-Pampeano Belt (Criado Roque, 1972a,b). In the San Rafael Block, the presence of Precambrian or Cambrian metasediments and eruptives is highly probable (La Ventana Formation). These rocks are covered unconformably by Cambro-Ordovician limestones. Towards the southeast, in the Province of La Pampa, the existence of Precambrian rocks presumed by Criado Roque needs to be confirmed. The dated occurrences are Paleozoic: Lihuel-Calel is Upper Permian (Halpern et al., 1971) and Pichi Mahuida has 550 + 35 m.y. (Halpern et al., 1972). The Mendocino-Pampeano Belt seems to have developed after the regeneration of the structures related to the Brasiliano Cycle. These structures follow the southern edge of the Rio de La Plata Craton and are exposed in small nuclei on the north-Pampean Plain. The geosynclinal evolution took place in Eo- and Meso-Paleozoic.

Farther south, in the Provinces of Rio Negro, Neuquén and Chubut, the exposed basement is constituted of metasediments considered of Precambrian age. They are penetrated by granites of Paleozoic age, till Permian (Halpern, 1968). The possibility that the metasedimentary complex is older, should not be overlooked; this would confirm the existence of an Upper Precambrian-Cambrian folded belt around the southern border of the South American Platform, regenerated in the Paleozoic. This belt would coincide with the 500-600 m.y. geochronological province that Halpern et al. (1972) suggested to cross the Argentina territory.

The Sierras Pampeanas, the Pre-Cordillera, the Eastern Cordillera and the Puna, in NW Argentina, and neighboring regions of Chile and Bolivia, show clear evidences of a geosynclinal evolution related to the Brasiliano Cycle. Borello (1969) distinguished a monoliminal geosynclinal evolution in that region, including an eastern miogeosyncline and a western eugeosyncline with ophiolites. This evolution took place in the Upper Precambrian and Lower Cambrian, with deposition of flysch in both zones and limestones in the miogeosyncline. Molasses constituted at the end of the cycle in the Provinces of Catamarca and Cordoba (Ambato Group). The flysch is intensely folded and re-folded, having been generally metamorphosed in greenschist and amphibolite facies, with intensity growing from E to W. Migmatization and granite intrusions took place in the inner zone; some of these rocks provided pebbles for the Cambrian and Lower Tremadocian conglomerates. Amphibolite facies is observed in the Puna, Eastern Cordillera and Sierras Pampeanas (Caminos, 1972, Gordillo and Lencinas, 1972).

Almost all of the Sierras Pampeanas mas-

sifs are constituted by a crystalline basement, which shows metasedimentary rocks metamorphosed in greenschist and amphibolite facies, partially migmatized and intruded by granitoids. Its age was determined by Rb/Sr isochrons corresponding to the Upper Precambrian; the results point out effects of the Brasiliano Cycle and remobilization of older, probably Upper Precambrian, rocks (Cingolani and Varela, 1975).

Several granitoid rocks of the Sierras Pampeanas have been dated. There are granites related to the Brasiliano Cycle and others related to a tectono-magmatic reactivation with intense acid and intermediate plutono--volcanic magmatism (Stepanicic and Linares, 1969, Halpern et al., 1970, Gonzalez and Toselli, 1974). This process affected a zone extending at least between the Provinces of San Luis and Catamarca. It seems to be a reflected reactivation constituting an effect on the platform of the tectonic and magmatic processes which took place in the Paleozoic geosynclines at its border. Thus, the Sierras Pampeanas must be considered a reactivated area of the South American Platform.

The Sierras Transpampeanas shall be excluded from the South American Platform; they present Ordovician metasediments of a Paleozoic geosyncline.

The problem of the Precambrian-Cambrian limit surges in considering the stratigraphic relations, which in northwestern region of Argentina are the closest to that limit in South America. In the Sierra Villicun and the Sierra Chica de Zonda (Province of San Juan) there are non-metamorphic limestones, of Lower Cambrian, containing fossils of the *Ollenelus* fauna (Borello, 1964). The basement of these layers, thought not in direct contact with them, is exposed in the area. It is constituted by intensily metamorphosed and even migmatized rocks (Sierra Pie de Palo, 35 km E of Villicun).

In the Eastern Cordillera (Province of Salta) the Puncoviscana Formation is of Infracambrian age. It has flysch character, is little or non-metamorphosed and contains fossil remains with no stratigraphic value (Oldhamia, bilobites). It is penetrated by the Quesera granodiorite, dated of 530 ± 20 m.y. The Puncoviscana Formation and the intrusion are covered unconformably by the Mesón Group (Ramos, 1973), of probable Upper Cambrian age. This group is under the fossiliferous Lower Tremadocian beds.

In Peru, Precambrian rocks are exposed in the south (Cordillera de la Costa and Western Cordillera) and in the center and north (Eastern Cordillera and the Maranhão River valley). In the south, schists, gneisses and migmatites are exposed and were dated at 600 m.y. (Western Cordillera, Stewart et al., 1974), seeming to testify that Brasiliano episodes occured in the region. In the center and north, the exposed Precambrian rocks are very extensive. They are diverse metasediments of geosynclinal origin, including local basic eruptives, showing superposed folding and metamorphism of low pressure, even of amphibolite facies (Audebaud et al., 1971) with migmatization and granitization. These rocks form elevated, faulted nuclei, and are covered unconformably by the fossiliferous Ordovician beds (Dalmayrac, 1970).

In Equador, the basement of the Andean Belt seems to be exposed in a small area in the south, next to the coast, and in the axial region of the Eastern Cordillera. This is a little known area where elevated fault blocks, tilted towards east, expose metamorphic rocks of greenschist and amphibolite facies, showing local migmatization and granitization. These rocks are considered to be Precambrian although there are no stratigraphic and radiometric datings to prove it.

In Colombia, there are various regions in the Andean Cordillera where the Upper

Precambrian rocks occur: Sierra de Santa Marta, Guajira Peninsula, Central and Eastern Cordillera. The presence of Cambrian and Ordovician fossils and the low-medium degree of metamorphism in the Paleozoic rocks facilitate the distinction between them and the Precambrian rocks. The latter are schists, gneisses, migmatites and granites. In the Sierra de Santa Marta (Radelli, 1962), the Precambrian complex is formed of lithologies of high amphibolite to granulite facies, with acid intrusions dated of 1400 m.y. (Rb/Sr isochron) and 753 m.y. (Pinson et-al., 1962; Irving, 1971; MacDonald and Hurley, 1969). The lithologic nature and the radiometric values suggest the existence of an ancient nucleus, perharps even older than 1400 m.y., which seems to have been rejuvenated in the Upper Precambrian. The Eastern Cordillera in Colombia forks of into two branches that penetrate Venezuela. Upper Precambrian rocks exist in both.

The oldest rocks of Venezuelan Andes are included in the Iglesias Group (Kunding, 1938) of Upper Precambrian age. They are schists, gneisses, migmatites and amphibolites, very well developed in the Barinas State, where they have been described by Schubert (1968). The Bela Vista Formation shows a lower degree of metamorphism than that Group and is older than 660 ± 30 m.y., which is the minimum age of the migmatitic gneisses associated to it (Martin Bellizzia, 1968). Rocks of the Yumare Complex occur in the western Caribe Range, similar to those of the Santa Marta Massif of Colombia. These rocks show metamorphism of amphibolite and granulite facies and have associated anorthosites in the San Quentin Massif (Bellizzia, 1973). Age of 1250 m.y. has been obtained for the Precambrian rocks from Guajira Arch (Bellizzia, 1973).

There are doubts with respect to the existence of Precambrian rocks in Chile. There are metamorphic rocks attributed to a crystal-line basement in the coastal region between

Valparaiso and the Taitas Peninsula, as well as other locations in the north and south. Bonorino (1971) considered them Neo-Paleozoic, while other authors suppose them to be Eo-Paleozoic or Precambrian (Miller, 1973). This would be the case for the occurrences north of the Santiago parallel (Miller, 1973) which are noted in Fig. 1.

7. CONCLUSIONS

The South American Platform consolidated at the end of the Brasiliano Cycle, attaining orthoplatform conditions after the Cambro-Ordovician. Its southern and western borders, respectively adjacent to the Patagonian Platform and the Andean Chain, are hidden under the sedimentary cover. To the north, and east, its borders form a continental margin of Atlantic type.

A very extensive cratonic area was consolidated after the Trans-Amazonic. During the Upper Precambrian, regeneration and geosynclinal evolution occurred, along marginal belts and regions between the not regenerated portions. These acted as forelands during the Uruaçuano and Brasiliano Cycles. Some portions also constitute median massifs, geanticlines and fault-blocks; they were remobilized with intensity in inverse relation to their size.

The Pre-Uruaçuano structures are scarcely known, thought they seem to have been remobilized through tectonic, magmatic and thermal processes of the Trans-Amazonic. The oldest rocks are metasediments of high amphibolite and granulite facies, with associated ultrabasites. The Trans-Amazonic processes affected vast areas; they seem to include belts of geosynclinal evolution and other areas only isotopically rejuvenated.

The cratons became the settings for extensive tectonic-magmatic reactivation processes, with the formation of volcano-sedimentary covers. Intrusions of acid and alkaline materials as well as ruptural phenomena and reheating also took place on these cratonic areas.

The Brasiliano fold belts have several characteristic features in comparison with the fold regions.

The fold belts occupied a marginal position in relation to the cratons and show narrow, elongated forms, simple structure and rare expositions of the basement within them. The fold regions are located among different cratons, occupying extensive poligonal areas of thousands of square kilometers; they show a complex structural organization, involving various geosynclinal or fold systems, separated by several median massifs and geanticlines; within them, the pre-Brasiliano basement is frequently exposed.

Regarding the sedimentary filling, the belts include essentially detritic-chemical sequences, with few volcanic contributions; some stratigraphic units are transgressives over the cratons. In fold regions, terrigenous sediments predominate, limestones being rare, and the total thicknesses are smaller.

The belts present holomorphic folding trending parallel to the cratonic border, towards which the polarities are directed. The metamorphism is of greenshist facies, seemly of low-intermediary pressure type. The pre-tectonic magmatism was practically absent; acid magmatism generated only some post--tectonic stocks restricted to the inner zones. In the fold regions, each system shows holomorphic folding with longitudinal trend, but the polarities are indefined or badly defined. Reactivations of deep and ancient faults where important in the devolopment of the regions and their tectogenesis. Metamorphisms was of greenschist and amphibolite facies, of lowmedium pressure type. Migmatization was frequent. The pre-tectonic magmatism was poorly developed, but the sintectonic was extremely

active and shows affinity to the geanticlines and median massifs.

In the fold belts, molassic sediments fill foredeeps, intradeeps and marginal troughs. Subsequent volcanism did not occur. Molasse deformations become less intense as they go from the interior of the belt towards the cratonic areas. In fold regions, intradeeps are superimposed to the folded systems and their borders. The molasses show different structural and stratigraphic stages; to the intermediary stage are associated acid-intermediate and subordinate basic volcanic rocks, with important mineralizations. Molasse deformations are much more intense in the lower units than in the upper.

In the regions and belts, the analysis of the lithology of the orogenic period reveals that the Brasiliano Cycle produced only moderate reliefs.

The mineral resources of the folded belts are singenetic, stratiform and remobilized ones. In the folded regions they are more varied, with lithophile and siderophile elements of granitic affinity associated to pegmatites, skarnites and greisens. In addition, there are metals in vein deposits, concentrated from the sediments.

The facts and inferences presented for the Patagonian Platform and Andean Chain, seem to indicate that the succeeding fold belts developed in Phanerozoic times, along the southern and western border of the South American Platform, were stablished over an extensive Upper Precambrian folded unit around the Amazonic-Rio de La Plata cratons. There is not sufficient informations on the number of Precambrian tectono-magmatic cycles, but the youngest one certainly can be correlated to the Brasiliano.

The rocks of the Andean Chain and of the southern border of the South American Platform, related to the Brasiliano Cycle, show linear folding and metamorphism of greenschist-amphibolite facies of low-medium pressure type, including migmatization and active anatexis. These characteristics are similar to those of other Brasiliano fold regions, contrasting notably with those of Uruaçu Belt. The latter is characterized by a scarcity of migmatites and granites, high pressure metamorphism and the development of basicultrabasic bodies.

The fold belts and regions developed at the east of Amazonic-Rio de La Plata cratons finished their evolution in Cambro-Ordovician times. After the consolidation, it followed a typical platformal evolution, characterized by the development of the large Paleozoic Paraná and Parnaíba Syneclises, which may be figured as frustrated geosynclines.

Phanerozoic sedimentary areas show a marked influence of Precambrian structural framework, particularly that of the Upper Precambrian. Generally, the belts and regions consolidated as a result of the Brasiliano Cycle show subsidence tendencies, while the cratonic nuclei, geanticlines and median massifs show a tendency for positive movements.

SUMMARY

This paper deals with the structural organization and tectonic evolution of South American Continent basement during the Upper Precambrian.

The South American Platform is the old platform of South America. It has more than half of this extension covered by sediments and volcanic rocks of Phanerozoic age; the basement is exposed in three vast shields and several little massifs.

In the exposed basement some cratonic

nuclei have been distinguished, with structures developed in the Middle Precambrian (Trans-Amazonic) and Lower Precambrian (Jequié and Guriense). The Lower Precambrian structures are described in small scattered nuclei, all the rest seeming to have been remobilized by tectonic, magmatic and thermal processes of Trans-Amazonic age. These processes affected large areas but are still insufficiently understood.

In the Upper Precambrian, these cratonic nuclei underwent intense process of reactivation, in large areas, with formation of volcano-sedimentary covers, acid, basic and alkaline intrusive rocks, cataclastic zones and thermally affected zones.

During the Upper Precambrian, geosynclinal evolution processes developed at the borders and between the cratons, generating fold belts and regions. The firstly developed belt is located in Central Brazil, related to the Uruaçuano Cycle (ca. 1300-1000 m.a.). The Espinhaço and Uruaçu Belts are attributed to this cycle.

The other units are related to the Brasiliano Cycle (1000 m.y. to Cambro-Ordovician time). The fold belts are located in marginal po-

sition and the fold regions are between cratonic areas: both show different characteristic of organization, sedimentation, structures, tectonism, metamorphism, magmatism and metallogenesis.

In the southern border of the South American Platform a fold region developed, which possibly represents the extension of the Southeastern Fold Region, and continues to the Andean Belt.

The South American Platform consolidated during Cambro-Ordovician time. Its western and southern adjacent areas were places of geosynclinal evolution up to the Devonian in the Patagonian Platform and up to the Cenozoic in the Andean Chain. The eastern half of the South American Platform had a platformal evolution since the Silurian.

AKNOWLEDGEMENTS

The Authors are grateful to the Fundação de Amparo à Pesquisa do Estado de São Paulo, the Conselho Nacional de Desenvolvimento Científico e Tecnológico and the Superitendência de Desenvolvimento do Nordeste, for the support in the field investigations at many opportunities.

REFERENCES

ALMEIDA, F.F.M. de - 1964 - Geologia do Centro-Oeste Matogrossense. Div. Geol. Min. Bol. 215, Dep. Nac. Prod. Min., Rio de Janeiro.

ALMEIDA, F.F.M. de - 1967 - Origem e evolução da Plataforma Brasileira. Div. Min. Geol., Dep. Nac. Prod. Min., Bol. 236. Rio de Janeiro.

ALMEIDA, F.F.M. de - 1968 - Evolução Tectônica do Centro-Oeste brasileiro no Proterozóico Superior. An. Acad. Brasil. Ciênc. 40 (supl.): 285-295, Rio de Janeiro.

ALMEIDA, F.F.M. de - 1969 - Diferenciação tectônica da Plataforma Brasileira. Anais 230 Congr. Bras. Geol., p. 29-46, Soc. Bras. Geol., Salvador.

ALMEIDA, F.F.M. de - 1971 - Geochronological division of the Precambrian

- of South America. Rev. Bras. Geoc. 1 (1): 13-21, São Paulo.
- ALMEIDA, F.F.M. de 1974a Evolução tectônica do Craton do Guaporé comparada com a do Escudo Báltico. Rev. Bras. Geoc. 4 (3): 191-204, São Paulo.
- ALMEIDA, F.F.M. de 1974b A antefossa do Alto Paraguai. XXVIII Congr. Bras. Geol., Bol. 1: 716-717 (Resumos). Soc. Bras. Geol., Porto Alegre.
- ALMEIDA, F.F.M. de 1974c Sistema tectônico marginal do Craton do Guaporé. XXVIII Congr. Bras. Geol., Bol. 1: 701-705 (Resumos). Soc. Bras. Geol., Porto Alegre.
- ALMEIDA, F.F.M. de; AMARAL, G.; COR-DANI, U.G.; KAWASHITA, K. - 1973 - The Precambrian evolution of the South American Cratonic Margin South of the Amazon River. In The ocean Basins and Margins (ed. Naim, A.E. -Stehli, F.G.), 1:411-446. Plenum Publ. Co.
- ALMEIDA, F.F.M. de; LEONARDOS Jr.,
 O.H.; VALENÇA, J. 1971 Review on granitic rocks of
 Northeast South America. Int.
 Un. Geol. Sciences, Haarlem.
- AMARAL, G. 1974 Geologia Pre-Cambriana da região Amazônica. Unpublished thesis, Inst. Geoc. Univ. São Paulo.
- AMOS, A.J.; QUARTINO, N.J.; ZARDINI, R
 A. 1971 El Grupo La Tinta
 (Provincia de Buenos Aires, Argentina): Paleozoic o Precambri

 ∞? An. XXV Congr. Bras. Geol.

- 1: 211-222, Soc. Bras. Geol., São Paulo.
- AUDEBAUD, E.; BARD, J.P.; CAPDEVILA,
 DALMAYRAC, B.; MAROCCO,
 R.; MEGARD, F. and PAREDES,
 J. 1971 Le métamorphisme
 précambrien de basse pression des
 Andes orientales du Pérou. C.R.
 Acad. Sc. Paris, 273: 450-453.
- BARBOSA, A.L.M. 1968 Sedimentação e tectônica do Quadrilátero Ferrífero. XXII Congr. Bras. Geol., Resumos das comunicações, p. 110-111, Belo Horizonte.
- BARBOSA, O. 1970 Geologia Econômica de parte da região do Médio São Francisco, Nordeste do Brasil. Div. Fom. Prod. Min., Bol. 140, Dep. Nac. Prod. Min., Rio de Janeiro.
- BARON, C.N. 1969 K'mudku mylonite episode. Notes on the Stratigraphy of Guiana. Proc. VII Guiana Conf., Paramaribo.
- BEISIEGEL, V.R.; BERNARDELLI, A.L.; DRUMMOND, N.F.; RUFF, A.W.; TREMAINE, J.W. 1973 Geologia e recursos minerais da Serra dos Carajás. Rev. Bras. Geoc. 3(4): 215-242, São Paulo.
- BELLIZZIA G. A. 1973 Rocas precambricas en el Sistema Montañoso del Caribe. II Congr. Latino-Americano de Geol., Resúmenes, p. 48-49. Caracas.
- BELLIZZIA G. A. 1975 Diabasas post-Roraima en la Guyana Venezolana. X Conf. Geol. Inter-Guianas, Bol. 2:30-32, Belém.

- BERBERT, C.O. 1970 Geologia dos Complexos básico-ultrabásicos de Goiás.

 An. XXIV Congr. Bras. Geol., 41-50. Soc. Bras. Geol., Brasília.
- BONORINO, F.G. 1971 Metamorphism of the crystalline basement of Central Chile, Jour, Petrol., 12: 149-175.
- BORRELO, A.V. 1964 Los rasgos morfoestructurales de la provincia de La Rioja y sus relaciones com el desarrollo de los geosinclinales en el oeste argentino. Rev. Museo de La Plata (N. Serie), t. 5, Geol. nº 34, La Plata.
- BORRELO, A.V. 1969 Geosinclinales de la Argentina. An. Dir. Nac. Geol. Min., v. XIV, 188 pp. Buenos Aires.
- BRITO NEVES, B.B. 1968 Contribuição ao Lexico Estratigráfico do Leste do Brasil. IV Simp. Geol. Nordeste, Soc. Bras. Geol., 215 p. Recife.
- BRITO NEVES, B.B. 1975 Regionalização geotectônica do Pré-Cambriano nordestino. Unpublished thesis, Inst. Geoc. Univ. São Paulo.
- BRITO NEVES, B.B. Geocronologia da Chapada Diamantina e seu embasamento. Rev. Bras. Geoc. (to be published).
- BRITO NEVES, B.B.; PESSOA, R.R. 1974 Considerações sobre as rochas
 graníticas do Nordeste Oriental,
 XXVIII Congr. Bras. Geol., Bol. 1:
 211-214, Soc. Bras. Geol., Porto
 Alegre.
- CAMINOS, R. 1972 Sierras Pampeanas de

- Tucuman, Catamarca, La Rioja y San Juan. Geologia Regional Argentina, Acad. Nac. Ciencias, p. 41-79, Cordoba.
- CHOUBERT, B. 1974 Le Precambrien des Guyanes. BRGM, Mem. 81.
- CINGOLANI, C.A. and VARELA, R. 1975 Geocronologia Rubidio-Estroncio
 de las rocas ígneas y metamórficas
 de las Sierras Chica y Grande de
 Cordoba, Republica Argentina.
 119 Cong. Ibero-Americano de
 Geologia Economica, tomo I, p.
 9-35.
- CLOUD, P.E. and DARDENNE, M.A. 1973 Proterozoic age of Bambui Group
 in Brazil. Geol. Soc.America,
 Bull., 84 (5): 1673-1676.
- COLVÉE G. P. SZCZERBAN, E.; TALWK-DAR, S.C. - 1975 - Intrusive granites into the Roraima Group, Serrania del Peru, Território Federal Amazonas, Venezuela. X Conf. Geol. Interguianas, Bol. 2: 17-18, Belém.
- CONTE, D.; HASUI, Y, 1971 Geochronology of Eastern Paraguay by the Potassium-argon method. Rev. Bras. Geoc. 1 (1): 33-43, São Paulo.
- CORDANI, U.G. 1973 Evolução geológica Pré-Cambriana da faixa costeira do Brasil entre Salvador e Vitória. Unpublished thesis, Inst. Geoc. Univ. São Paulo.
- CORDANI, U.G.; DELHAL, J.; LEDENT, D.

 1973 Orogèneses superposées
 dans le Precambriem du Brésil
 Sud-Oriental (États de Rio de
 Janeiro et de Minas Gerais).

- Rev. Bras. Geoc. 3 (1): 1-22, São Paulo.
- CORDANI, U.G.; HALPERN, M.; BERE-NHOLC, M. - 1974 - Comentários sobre as determinações geocronológicas da Folha de Porto Alegre. Texto Explicativo das Folhas de Porto Alegre e Lagoa Mirim, 70-77. Dep. Nac.Prod. Min., Rio de Janeiro.
- CORDANI, U.G.; KAWASHITA, K. 1971 Estudo geocronológico pelo método Rb Sr de rochas graníticas intrusivas no Grupo Açungui. Anais XXV Congr. Bras. Geol., 1: 105-110, Soc. Bras. Geol., São Paulo.
- CRIADO ROQUE, P. 1972a Bloque de San Rafael. Geologia Regional Argentina. Acad. Nac. Ciencias, pp. 288--295. Cordoba.
- CRIADO ROQUE, P. 1972b Cinturon movil Mendocino-Pampeano. Geologia Regional Argentina, Acad. Nac. Ciencias, p. 297-303. Cordoba.
- CUERDA, A.J.; CINGOLANI, C.A. and BAR-RANQUERO, H.R. 1975 Estratigrafia del basamento precambrico en la comarca de los Cerros Pan de Azúcar-Del Corral, Sierras Australes (Província de Buenos Aires) II Cong. Ibero-Americano de Geologia Economica, tomo I, p. 57-63.
- DALMAYRAC, B. 1970 Mise en évidence d'une chaîne anté-ordovicienne et problablement précambrienne dans la Cordillère orientale du Pérou Central (région de Huanu
 ©). C.R. Acad. Sc. Paris, 270: 1088-1091.

- DANNI, J.G.M.; DARDENNE, M.A.; FUCK, R.A.; RIBEIRO, M.J. 1973 Geologia da extremidade sudoeste da Serra Dourada. Rev. Bras. Geoc. 3 (3): 160-180, Soc. Bras. Geol., São Paulo.
- DORR II, J.V.N. 1969 Physiographic, Stratigraphic and Structural Development of the Quadrilatero Ferrífero, Minas Gerais, Brazil. Geol. Surv. Prof. P. 641 A.
- EBERT, H. 1956 in Relatório anual do Diretor de 1955, Div. Geol. Min., p. 62-81. Dep. Nac. Prod. Min., Rio de Janeiro.
- EBERT, H. 1968 Ocorrências da fácies granulítica no sul de Minas Gerais e em áreas adjacentes, em dependência da estrutura orogênica: hipóteses sobre sua origem. An. Acad. Brasil. Ciênc. 40 (supl.): 215-219, Rio de Janeiro.
- EBERT, H. 1974 O Grupo Eleutério e a Falha Jacutinga (Nordeste de SP). XXVIII Congr. Bras. Geol. 1: 726-730, Soc. Bras. Geol., Porto Alegre.
- FERRANDO, L.A.; FERNANDEZ, A.N. -1972 Esquema tectônico-cronoestratigrafico del Predevoniano del
 Uruguay. An. XXV Congr. Bras.
 Geol.,1: 199-210, Soc. Bras.
 Geol., São Paulo.
- FERREIRA, E. O. 1972 Explanatory note of the Tectonic Map of Brazil.

 Dep. Nac. Prod. Min., Bol. 1.

 Rio de Janeiro.
- GIRARDI, V.A.V.; CORDANI, U.G.; CANDI-DIDO, A.; MELFI, A.J.; KAWA-

- SHITA, K. 1974 Geocronologia do complexo básico-ultrabásico pré-brasilianano de Pien, Pr. Resumos das Comunicações, Bol. 1:532-533,XXVIII Congr. Bras. Geol., Porto Alegre.
- GONZALEZ, R.R.; TOSELLI, A.J. 1974 Radiometric dating of igneous rocks from Sierras Pampeanas, Argentina. Rev. Bras. Geoc. 4(3): 137-141, São Paulo.
- GORDILLO, and LENCINAS, A.N. 1972 Sierras Pampeanas de Cordoba y San Luis. Geologia Regional Argentina, Acad. Nac. Ciencias, p. 1-39, Cordoba.
- GORLT, G. 1972 Fazieswechsel und Metamorphose in der westlichen Serra Negra (Espinhaço Zone, Minas Gerais, Brasilien). Geol. Rund., 61:166 - 201, Stuttgart.
- HALPERN, M. 1968 Ages of Antartic and Argentine rocks bearing on continental drift. Earth Planet. Sc. Letters, 5: 159-167, Amsterdam.
- HALPERN, M. 1972 Geochronologic evolution of Southern South America. An. Acad. Bras. Cienc. 44 (Supl.): 149-160, Rio de Janeiro.
- HALPERN, M.; LINARES, E. and LATORRE, C.O. 1970 Estudio preliminar por el metodo estroncio-rubidio de rocas metamorficas y graniticas de la Provincia de San Luis, Republica Argentina. Rev. Asoc. Geol. Argentina, XXV (3): 293-302.
- HALPERN, M.; LINARES, E. and LATORRE, C.O. - 1971 - Edad rubudio-

- -estroncio de rocas volcanicas e hipabisales (?) del area norte de la Patagonia, Republica Argentina. Rev. Asoc. Geol. Argentina, XXVII (2): 169-174.
- HALPERN, M.; URQUHART, M.U. and LINA-RES, E. - 1972 - Radiometric ages of crystalline rocks from Southern South America as related to Gondwana and Andean geologic provinces. Conf. on Solid Earth Problems, Com. Argentino del Manto Superior, II: 245-256, Buenos Aires.
- HARRINGTON, H.J. 1970 Las Sierras Australes de Buenos Aires, República Argentina: cadena aulocogénica. Rev. Asoc. Geol. Argentina, XXV (2): 151-181, Buenos Aires.
- HASUI, Y.; ALMEIDA, F.F.M. de 1970 Geocronologia do Centro-Oeste brasileiro. Bol. Soc. Bras. Geol. 19: 5-26, São Paulo.
- HASUI, Y.; CARNEIRO, C.D.R.; COIMBRA, A.M. - 1975a - The Ribeira Folded Belt. Rev. Bras. Geoc. 5 (4), São Paulo.
- HASUI, Y.; HENNIES, W.T.; IWANUCH, W.

 1975b Idades potassio-argonio do Precambriano da região
 centro-norte do Brasil. Bol. IG
 6: 77-83, Inst. Geoc. Univ. São
 Paulo.
- HASUI, Y. and ALMEIDA, F. F. M. de 1976 - A faixa de dobramentos Uruaçu no Brasil Central. III9 Cong. Latinoamericano de Geologia, Anals (in press). México

- HERZ, N. 1970 Gneissic and igneous rocks of the Quadrilátero Ferrífero, Minas Gerais, Brazil. US Geol. Survey. Prof. Paper 641-B.
- HETTICH, M. 1975 Zur genese des Macaúbas und Geologie des Gebietes nördlich der Serra Negra (Minas Gerais, Brasilien). Geol. Ib. B-14, s. 47-48, Hannover.
- HUMPHREY, F.L.; ALLARD, G.O. 1969 Geologia da area do Domo de
 Itabaiana e sua relação com a
 Geologia de Propriá. CENPES /
 PETROBRÁS, Publ. Esp., Rio
 de Janeiro.
- HURLEY, P.M.; ALMEIDA, F.F.M. de; MEL-CHER, G.C.; CORDANI, U.G.; RAND, Jr.; KAWASHITA, K.: VANDOROS, P.; PINSON, W.H. Jr.; FAIRBAIRN, H.W. - 1967 -Test of Continental drift by comparison of radiometric ages. Science 157 (3788): 495-500.
- HURLEY, P.M.; FAIRBAIRN, H.W.; GAU-DETTE, H.E.; MENDONZA, V.; MARTIN-BELLIZIA, C.; ESPE-JO, A. - 1973 - Progress report on age dating in the Northern Guyana Shield. II Congr.Lat.Ama. Geol., 1 (Abstract).
- IRVING, E.M. 1971 La evolucion estructural de los Andes mas septentrionales de Colombia. Min. Minas y Petroleo, Bol. Geologico, XIX (2):90 p.
- ISOTTA, C.L.; CAMPOS, A.C.R.; YOSHIDA, R. 1969 Striated pavement of the Upper Precambrian glaciation in Brazil. Nature 222: 466-468, Londres.

- ISSLER, R.S. 1974 Esboço geológico-tectônico do Craton do Guaporé. XXVIII Congr. Bras. Geol., Bol. 1: 659-665. (Resumos). Soc. Bras. Geol., Porto Alegre.
- KÜNDING, E. 1938 Las rocas pre-Cretaceas de los Andes Centrales de Venezoela con algunas observaciones sobre su tectónica. Bol. Geol. y Min. 2(2-4): 21-43, Caracas.
- MARCHESE, H.G. 1974 Estromatolitos Gymnosolenidos en el lado oriental de Minas Gerais, Brazil. Rev. Bras. Geo. 4 (4): 257-271, São Paulo.
- KARFUNKEL, B; KARFUNKEL, J, 1975 Fazielle Entwicklung der mitteleren Espinhaço Zone mit
 besonder Berücksichtigung des
 Tillit Problems (Minas Gerais/
 Brasilien). Unpublished thesis,
 Uni. Freiburg.
- MARTIN-BELLIZZIA, C. 1968 Edades isotopicas de rocas venezollanas. Bol. Geol. X (19): 356 - 380, Caracas.
- MASCARENHAS, J.F. 1973 A geologia do Centro-leste do Estado da Bahia. Anais XXVII Congr. Bras. Geol., 35-66, Soc. Bras. Geol., Aracaju.
- MACDONALD, D.W. and HURLEY, P.M. 1969 Precambrian gneisses from Northern South America. Bull. Geol. Soc. America, 80: 1867-1872.
- MILLER, H. 1973 Caracteristicas estruturales del basamento geologico

- chileno. Asoc. Geol. Argentina, Actas del V. Cong. Geol. Argentino, IV: 101-115, Buenos Aires.
- MINIOLI, B. 1972 Aspectos geológicos da região litorânea Piçarras-Barra Velha, SC. Unpublished thesis, Inst. Geoc. Univ. São Paulo.
- MONTALVÃO, R.M.G. 1974 Esboço geológico-tectônico do Craton Guianês. XXVIII Congr. Bras. Geol. Bol. 1: 541-547. (Resumos). Soc. Bras. Geol., Porto Alegre.
- OLIVEIRA, M.A.F. 1973 Petrologia das rochas metamórficas da região de São José do Rio Pardo, S.P. Rev. Bras. Geoc. 3 (4): 257-278, Soc. Bras. Geol., São Paulo.
- OLIVEIRA, M.A.F.; ALVES, F.R. 1974 Geologia e Petrografia da Região de Caconde, SP. XXVIII Congr. Bras. Geol., 1:431-433, Soc. Bras. Geol., Porto Alegre.
- PEDREIRA, A.J.; SOUTO, P.G.; AZEVEDO, H. - 1969 - Metassedimentos do Grupo Rio Pardo, Bahia. Anais XXIII Congr. Bras. Geol. 87-99. Soc. Bras. Geol., São Paulo.
- PFLUG, R.; SCHOBBENHAUS, C.; RENGER, F. - 1969 - Contribuição à geotectônica do Brasil Oriental. Série Especial nº 9, SUDENE, Recife.
- PINSON, W.H., Jr.; HURLEY, P.M.; MEL-CHER, E. and FAIRBAIRN, H. - 1962 - K-Ar and Rb-Sr ages of biotites from Colombia, South America. Bull. Geol. Soc. America, 73: 907-910.
- PONÇANO, W.L.; PAIVA FILHO, A. 1975 -

- Diamictitos pré-cambrianos do Craton de São Francisco e rochas associadas, Minas Gerais e Bahia. Publ. 1050, Inst. Pesq. Tecn., São Paulo.
- PRIEM, H.N.A.; BOLRIJK, N.A.IM.; VER-DURMEN, F.A. Th.; VER SCHU-RE, R.H. - 1971 - Isotopic ages of the Trans-Amazonian acidic magmatism and Nickerie metamorphic episode in the Precambrian Basement of Suriname, South America. Geol. Soc. Am. Bull. 82 (6): 1667-1680.
- QUARTINO, B.J. and VILLAR-FABRE, J.F.

 1967 Geologia y petrología
 del basamento de Tandil y Barker, provincia de Buenos Aires,
 a la luz del estudio de localidades críticas. Rev. Asoc. Geol.
 Argentina, XXII (1). Buenos Aires.
- RADELLI, L. 1962 Introducción al estudio de la geologia y de la petrografia del Macizo de Santa Marta. Geologia de Colombia, Univ. Nacional de Colombia, 2: 41 - 155, Bogotá.
- RAMOS, V.A. 1973 Estructura de los primeros contrafueres de la Puna salto-jujeña y sus manifestaciones volcanicas asociadas. Asoc. Geol. Argentina, Actas del vº Cong. Geol. Argentino, IV: 159-202. Buenos Aires.
- ROSIER, G.F. 1965 Pesquisas geológicas na parte oriental do Rio de Janeiro e na parte vizinha do Estado de Minas Gerais. Div. Geol. Min. Bol. 222, Dep. Nac. Min., Rio de Janeiro.

- SCHOBBENHAUS, C. 1972 Relatório Geral sobre a Geologia da região setentrional da Serra do Espinhaço, Bahia Central. Série Geol. Reg. nº 19, Sup. Desenv. Nordeste, Recife.
- SCHUBERT, C. 1968 Geologia de la region de Barinitas - Santo Domingo, Andes Venezoelanos surorientales. Min. Minas Hidrocarb., Boletin de Geologia, X (19): 183-261, Caracas.
- SINGH, S. 1974 The tectonic evolution of that portion of the Guyana Shield represented in Guyana an evolution of the present status of investigations and correlations across the Guyana Shield. Rev. Bras. Geoc. 4 (1): 41-49, São Paulo.
- STEPANICIC, P.N. and LINARES, E. 1969 Edades radiometricas determinadas para la Republica Argentina y su significado geologico. Bol. Acad. Nac. Ciencias, t. XLVII, pp. 51-96, Cordoba, Argentina.
- STEWART, J.W.; EVERDEN, J.F. and SNEL-LING, N.J. - 1974 - Age determinations from the Andean Peru:

- a reconnaissance survey. Bull. Geol. Soc. America, 85: 1107-116.
- SUZSCZYNSKI, E. 1970 La géologie et la tectonique de la Plateform Amazonienne. Geol. Rund. 59 (3): 1232-1253.
- TURNER, J.C.M. 1972 Cordillera Oriental. Geologia Regional Argentina, Acad. Nac. de Ciencias, p. 117-142, Cordoba.
- UNESCO and ACADEMY OF SCIENCES OF THE USSR - 1973 - Explanatory note-Tectonic Map of Europe, Paris.
- VARELA, R. and CINGOLANI, C.A. 1975 Nuevas edades radiométricas del
 basamento aflorante en el perfil
 del Cerro Pan de Azúcar-Cerro
 del Corral y consideraciones sobre
 la evolucíon geocronológica de las
 rocas igneas de las Sierras Australes, Província de Buenos Aires.
 VIº Cong. Geol. Argentino, Actas
 (in press).
- WERNICK, E. 1967 Geologia da Região de Amparo. Bol. Paran. Geoc., 26: 40-41, Curitiba.